

-Ò⊷ FIRE HYDRANT

✓ VALVE (TYPE AS NOTED)

ALL RECORDS LISTED BELOW ARE IN THE OFFICE OF THE CIRCUIT CLERK AND EX-OFFICIO RECORDER OF WASHINGTON

B. FINAL PLAT OF FARMINGTON HEIGHTS PHASE 2: BY PAYA INC., LAZARO G. PAYA, AR PLS NO. 1380, RECORDED

A. WARRANTY DEED: LOTS 102 HOLDINGS, LLC, RECORDED MAY 17, 2019, FILE NO. 2019-14071.

COUNTY, ARKANSAS UNLESS OTHERWISE NOTED.

——— X———— WIRE FENCE LINE

—— · — ss — · — ss — · — SANITARY SEWER LINE

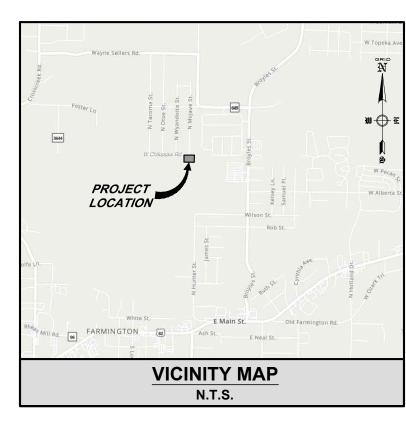
: = = = = = = = = = = = = STORM PIPE (TYPE AS NOTED)

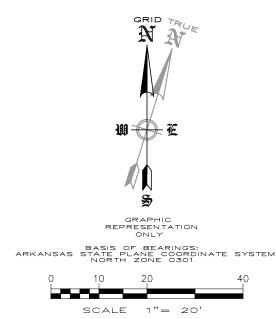
----- w -- · -- w -- · --- WATER LINE

— · — UGP — · — · — UGP — · — UNDERGROUND POWER LINE

— · — UGT — · — · — UGT — · — UNDERGROUND TELEPHONE LINE

— · — UGF0— · — · — UGF0— · — UNDERGROUND FIBER OPTIC LINE





PART OF LOT 6 OF FARMINGTON HEIGHTS PHASE 2, CITY OF FARMINGTON, WASHINGTON COUNTY, ARKANSAS, AS SHOWN ON FILE

BEGINNING AT THE SOUTHWEST CORNER OF SAID LOT 6, SAID POINT BEING A SET 1/2 INCH REBAR WITH CAP "PS 1559"; THENCE ALONG THE WEST LINE OF SAID LOT 6, NO2°29'46"E A DISTANCE OF 125.49 FEET TO A SET 1/2 INCH REBAR WITH CAP "PS 1559" AT THE NORTHWEST CORNER OF SAID LOT 6: THENCE LEAVING SAID WEST LINE AND ALONG THE NORTH LINE OF SAID LOT 6. S87°49'08"E A DISTANCE OF 50.33 FEET TO A SET 1/2 INCH REBAR WITH CAP "PS 1559"; THENCE LEAVING SAID NORTH LINE AND ALONG A CURVE TO THE RIGHT, SAID CURVE HAVING A RADIUS OF 13.00 FEET, AN ARC LENGTH OF 16.68 FEET AND A CHORD BEARING AND DISTANCE OF S51°03'20"E - 15.56 FEET TO A SET 1/2 INCH REBAR WITH CAP "PS 1559": THENCE S14°17'32"E A DISTANCE OF 56.99 FEET TO A SET 1/2 INCH REBAR WITH CAP "PS 1559"; THENCE ALONG A CURVE TO THE RIGHT, SAID CURVE HAVING A RADIUS OF 75.00 FEET, AN ARC LENGTH OF 21.98 FEET AND A CHORD BEARING AND DISTANCE OF S05°53'53"E - 21.90 FEET TO A SET 1/2 INCH REBAR WITH CAP "PS 1559" ON THE EAST LINE OF SAID LOT 6; THENCE ALONG SAID EAST LINE, S02°29'46"W A DISTANCE OF 39.85 FEET TO A SET 1/2 INCH REBAR WITH CAP "PS 1559" AT THE SOUTHEAST CORNER OF SAID LOT 6: THENCE LEAVING SAID EAST LINE AND ALONG THE SOUTH LINE OF SAID LOT 6, N87°49'08"W A DISTANCE OF 82.50 FEET TO THE POINT OF BEGINNING, CONTAINING 0.22 ACRES (9,492 SQUARE FEET), MORE OR LESS, AND SUBJECT TO ALL RIGHTS-OF-WAY, EASEMENTS AND RESTRICTIVE COVENANTS

FILE NO. 24A-315 OF THE WASHINGTON COUNTY RECORDS, AND BEING MORE PARTICULARLY DESCRIBED AS FOLLOWS: BEGINNING AT THE SOUTHEAST CORNER OF SAID LOT 8, SAID POINT BEING A FOUND 2 INCH ALUMINUM MONUMENT; THENCE ALONG THE SOUTH LINE OF SAID LOTS 7 AND 8. N87°49'08"W A DISTANCE OF 116.20 FEET TO A SET 1/2 INCH REBAR WITH CAP "PS 1559" THENCE LEAVING SAID SOUTH LINE, N02°29'46"E A DISTANCE OF 39.57 FEET TO A SET 1/2 INCH REBAR WITH CAP "PS 1559"; THENCE ALONG A CURVE TO THE LEFT, SAID CURVE HAVING A RADIUS OF 125.00 FEET, AN ARC LENGTH OF 36.63 FEET AND A CHORD BEARING AND DISTANCE OF N05°53'53"W - 36.50 FEET TO A SET 1/2 INCH REBAR WITH CAP "PS 1559"; THENCE N14°17'32"W A DISTANCE OF 34.51 FEET TO A SET 1/2 INCH REBAR WITH CAP "PS 1559"; THENCE ALONG A CURVE TO THE RIGHT, SAID CURVE HAVING A RADIUS OF 13.00 FEET, AN ARC LENGTH OF 24.16 FEET AND A CHORD BEARING AND DISTANCE OF N38°56'40"E - 20.83 FEET TO A SET 1/2 INCH REBAR WITH CAP "PS 1559" ON THE NORTH LINE OF SAID LOT 7; THENCE ALONG THE NORTH LINE OF SAID LOTS 7 AND 8, S87°49'08"E A DISTANCE OF 118.87 FEET TO A SET 1/2 INCH REBAR WITH CAP "PS 1559" AT THE NORTHEAST CORNER OF SAID LOT 8; THENCE ALONG THE EAST LINE OF SAID LOT 8, S02°22'59"W A DISTANCE OF 125.49 FEET TO THE POINT OF BEGINNING, CONTAINING 0.35 ACRES (15,199 SQUARE FEET), MORE OR LESS, AND SUBJECT TO ALL RIGHTS-OF-WAY, EASEMENTS AND RESTRICTIVE COVENANTS

CERTIFICATE OF APPROVAL OF UTILITY EASEMENTS:

THE UTILITY EASEMENTS ARE SATISFACTORY FOR PROVIDING PROPER SERVICE.


CERTIFICATE OF APPROVAL FOR RECORDING: THIS PLAT WAS APPROVED BY THE FARMINGTON PLANNING

LOTS 102 HOLDINGS, LLC PO BOX 1496 FARMINGTON, AR 72730 ENGINEERING SERVICES, INC.

1207 S. OLD MISSOURI ROAD P.O. BOX 282 SPRINGDALE, AR 72765

R-1

FRONT - 25' STREET SIDE - 25' REAR - 20'



REPLAT OF LOTS 6, 7 & 8

OF FARMINGTON HEIGHTS PHASE 2

CREATING LOTS 6A & 6B SCALE: 1"=20' DATE: August 9, 2023 DRAWN BY:KND/RER

ENGINEERING SERVICES, INCORPORATED SPRINGDALE, ARKANSAS W.O.# 23923 | SHEET **1** / **1**

RECORDING INFORMATION